

THE STREET



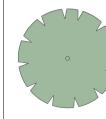
EXISTING SITE LAYOUT PLAN - 1:200



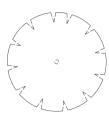
PROPOSED SITE LAYOUT PLAN - 1:200

C THIS DRAWING IS THE COPYRIGHT OF COUNTRY HOUSE HOMES LTD. & MUST NOT BE REPRODUCED IN PART OR WHOLE WITHOUT CONSENT. This drawing must not be scaled. ALL DIMENSIONS MUST BE CHECKED ON SITE/WORKSHOP WHERE APPLICABLE PRIOR TO COMMENCING THE WORKS. ANY DISCREPANCIES IN THIS DRAWING TO BE REPORTED TO COUNTRY HOUSE HOMES LTD.

KEY




EXISTING TREE RETAINED



EXISTING TREE REMOVED



PROPOSED NEW NATIVE HEDGEROWS & LOW LEVEL LANDSCAPING



GRASS / LAWN AREA



EXISTING PARKING Court and ENTRANCE DRIVEWAY



FOOTPATHS & PATIOS IN PERMEABLE SURFACING



OUTLINE OF EXISTING BUILDING TO BE REMOVED

A 03/09/21 REVISION ACCOMODATING PRE-APP FEEDBACK

EXISTING & PROPOSED SITE LAYOUT PLAN

No.99 THE STREET, NEWNHAM, SITTINGBOURNE, KENT, ME9 OLW

MR & MRS LAWSON



1:200@A1 SEP21 500/DL/002/A

SCALE 1:200